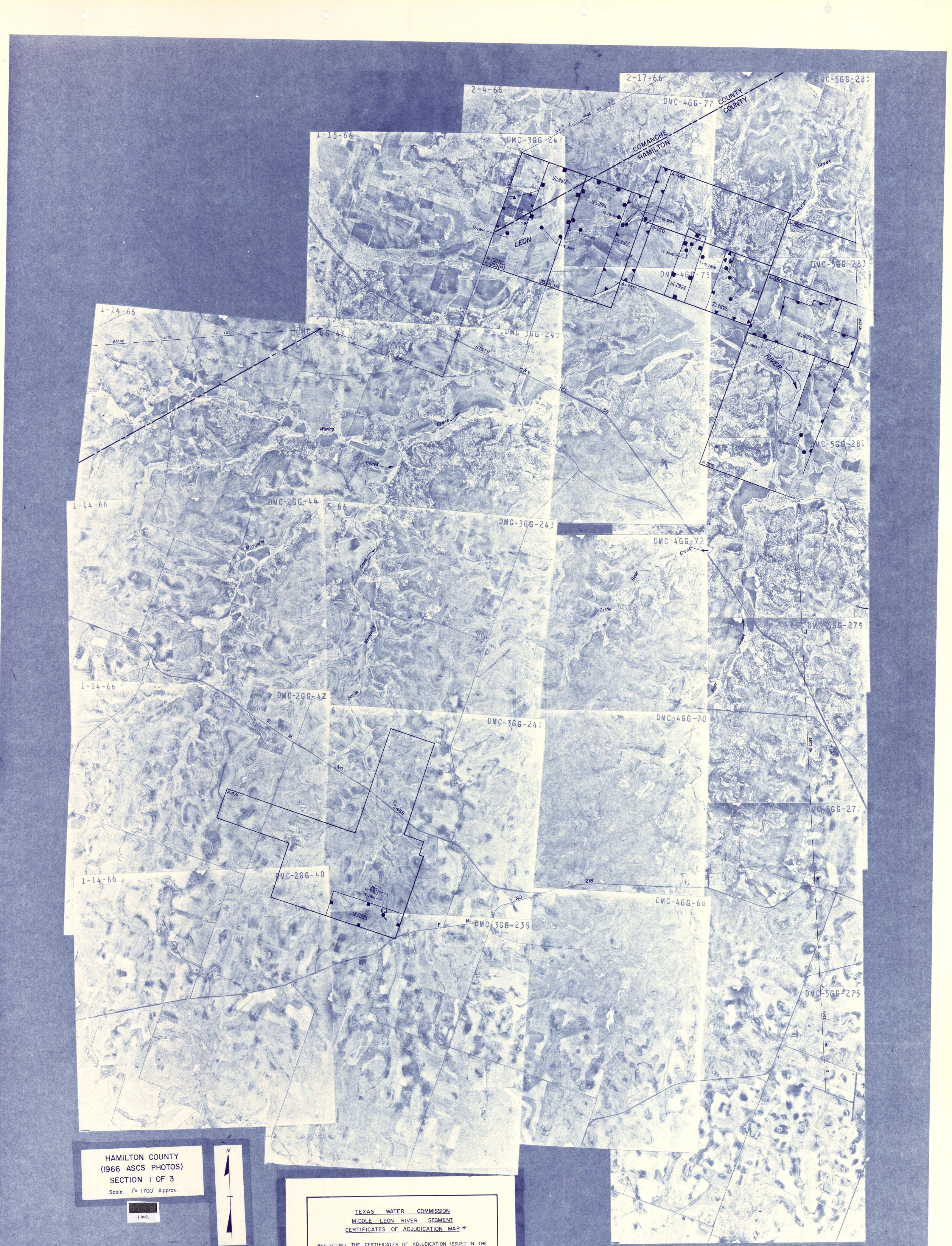


CO



REFLECTING THE CERTIFICATES OF ADJUDICATION ISSUED IN THE MIDDLE LEON RIVER SEGMENT OF THE BRAZOS RIVER BASIN IN ACCORDANCE WITH FINAL JUDGEMENT AND DECREE OF THE 52ND JUDICIAL DISTRICT COURT, CORYELL COUNTY, TEXAS, IN CAUSE NO. 18,062 IN RE: THE ADJUDICATION OF WATER RIGHTS IN THE MIDDLE LEON RIVER SEGMENT OF THE BRAZOS RIVER BASIN ON THE 20TH DAY OF APRIL, 1983.

\* NOTE: ORIGINAL SURVEY LOCATIONS AS SHOWN ON PHOTO MOSAIC, AND ANY REFERENCE THERETO, SHOULD BE CONSIDERED AS APPROXIMATE AND SHOULD NOT BE RELIED UPON FOR LAND TRANSACTIONS.

## AERIAL PHOTO MOSAICS

# LEGEND

### Symbols:

Car and A

- Authorized diversion from a specific point on a stream.
- Authorized diversion from any point on the perimeter of a reservoir.
- Authorized diversion is from any place along stream between these points.
- Ownership boundaries where not coincident with certificate of adjudication boundaries.

- Landhooks connect lands of one ownership.
- A-10 5 Abstract and survey numbers of original survey and boundary line.
- -Various symbols used to denote limits of certificates of adjudication. -
- Abbreviations:

-

- 12-2900 Certificate of adjudication number.
- Dam On channel dam authorized by certificate of adjudication.
- Res. Off channel reservoir authorized by certificate of adjudication.











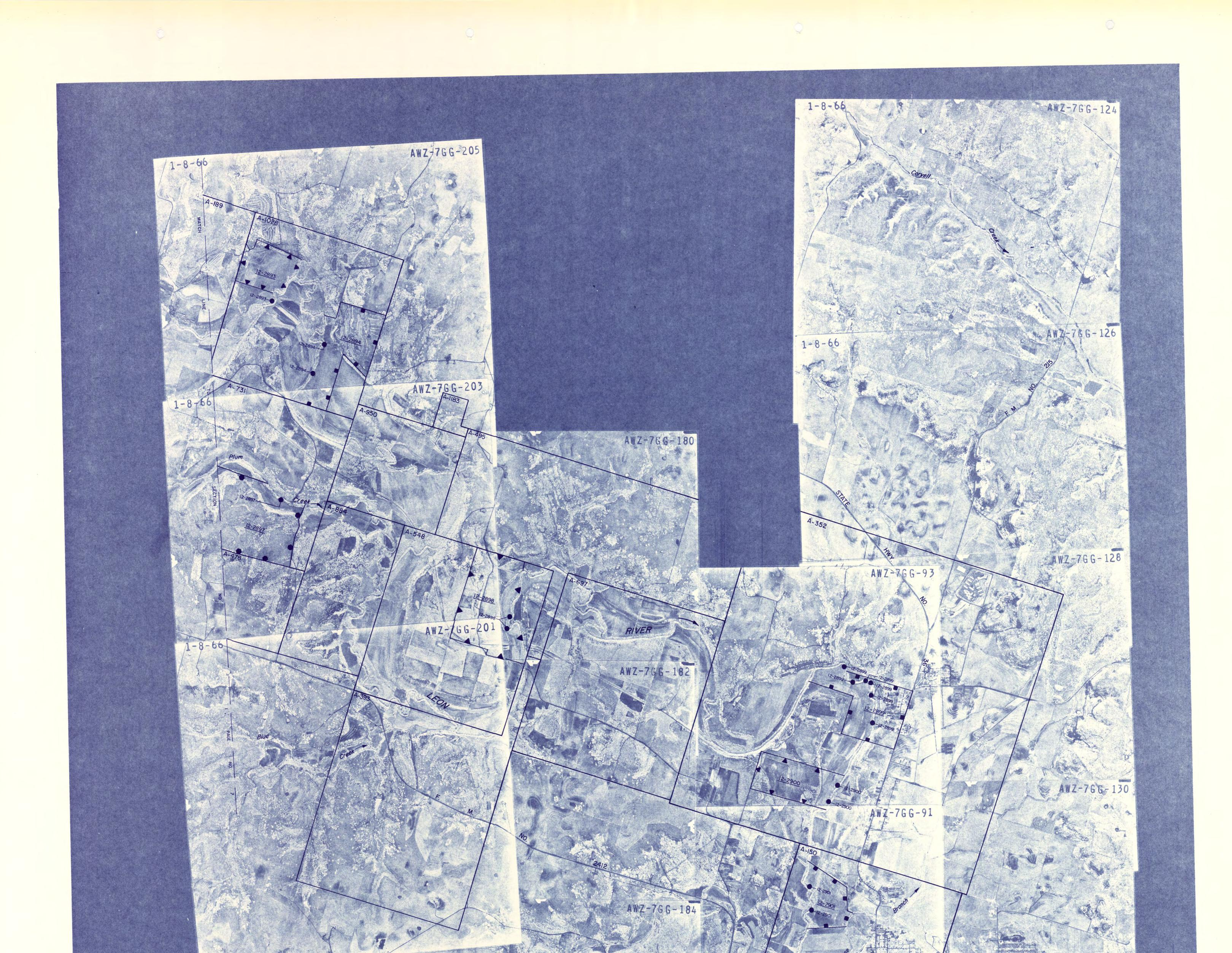
MOSAIC, AND ANY REFERENCE THERETO, SHOULD BE CONSIDERED AS APPROXIMATE AND SHOULD NOT BE RELIED UPON FOR LAND TRANSACTIONS.



GG-220







# TEXAS WATER COMMISSION MIDDLE LEON RIVER SEGMENT CERTIFICATES OF ADJUDICATION MAP \*

REFLECTING THE CERTIFICATES OF ADJUDICATION ISSUED IN THE MIDDLE LEON RIVER SEGMENT OF THE BRAZOS RIVER BASIN IN ACCORDANCE WITH FINAL JUDGEMENT AND DECREE OF THE 52ND JUDICIAL DISTRICT COURT, CORYELL COUNTY, TEXAS, IN CAUSE NO. 18,062 IN RE: THE ADJUDICATION OF WATER RIGHTS IN THE MIDDLE LEON RIVER SEGMENT OF THE BRAZOS RIVER BASIN ON THE 20TH DAY OF APRIL, 1983.

\* NOTE: ORIGINAL SURVEY LOCATIONS AS SHOWN ON PHOTO MOSAIC, AND ANY REFERENCE THERETO, SHOULD BE CONSIDERED AS APPROXIMATE AND SHOULD NOT BE RELIED UPON FOR LAND TRANSACTIONS.

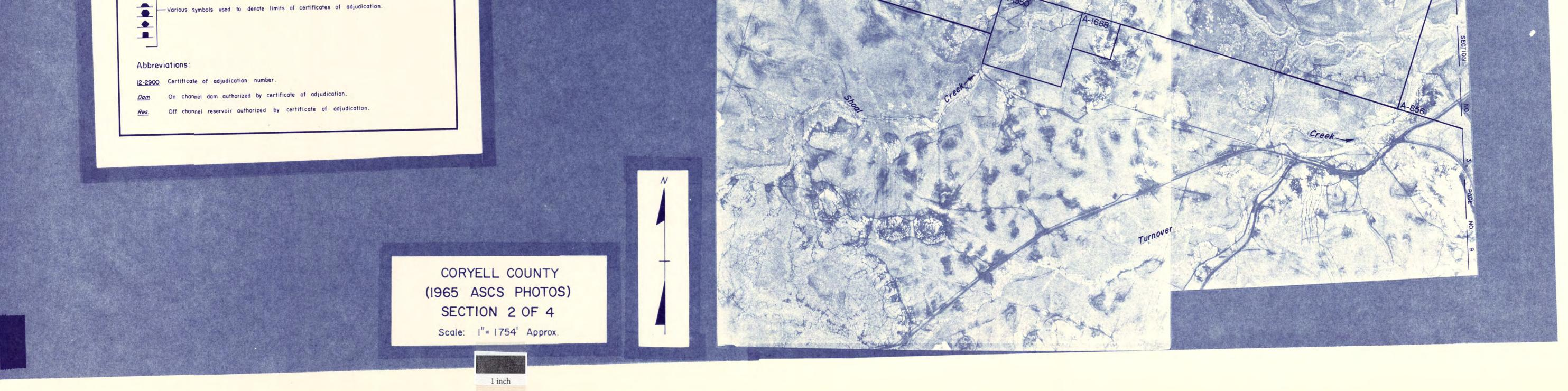
## AERIAL PHOTO MOSAICS

# LEGEND

### Symbols:

-

- Authorized diversion from a specific point on a stream. Authorized diversion from any point on the perimeter of a reservoir. Authorized diversion is from any place along stream between these points. Ownership boundaries where not coincident with certificate of adjudication boundaries. Landhooks connect lands of one ownership. A-10 5 Abstract and survey numbers of original survey and boundary line. .
  - Various symbols used to denote limits of certificates of adjudication.



AWZ-766-132

AWZ-786-134

AWZ-7GG-

AWZ-766-87





-