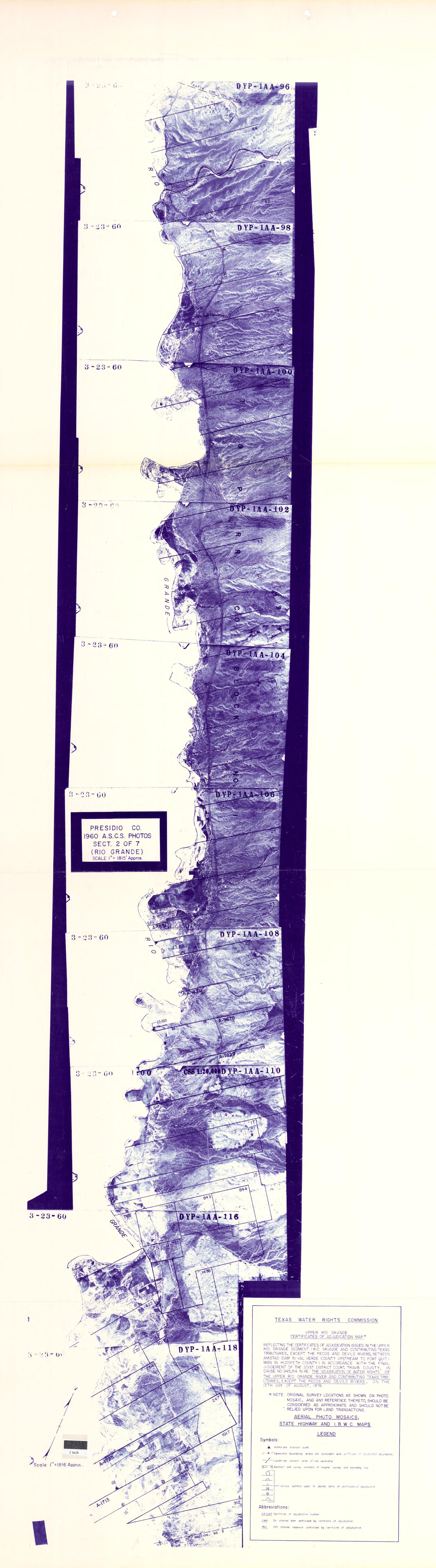




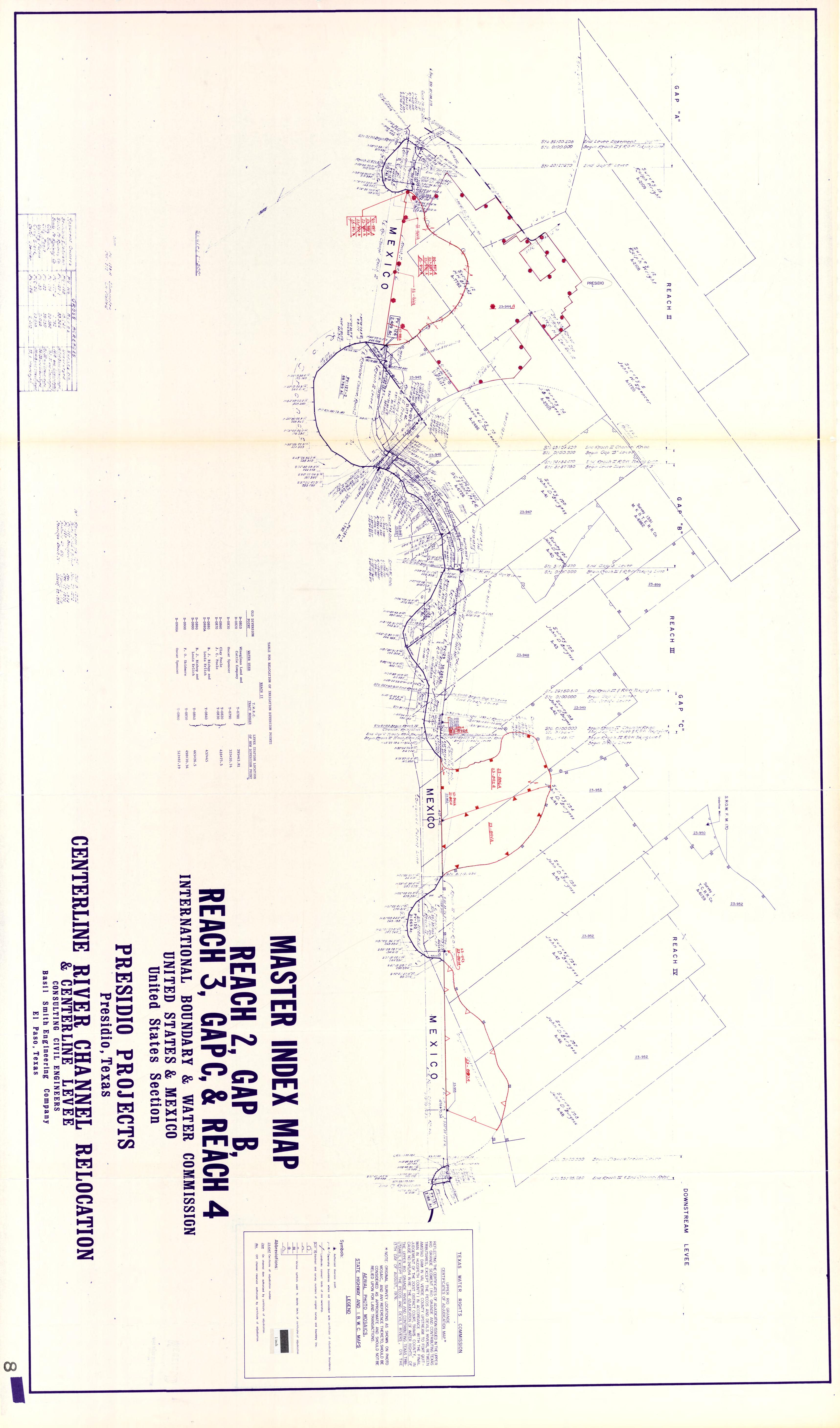
•





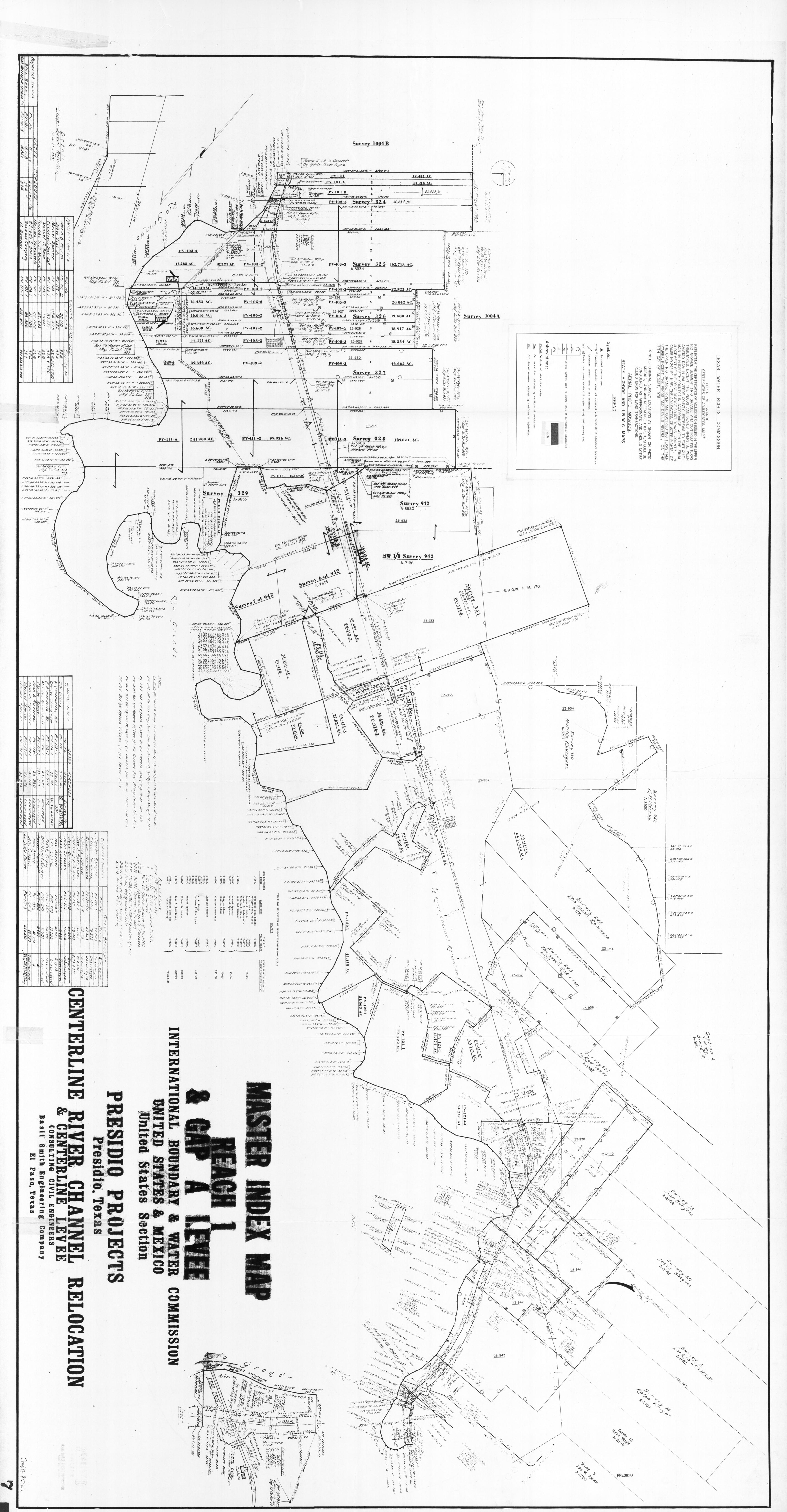


CT



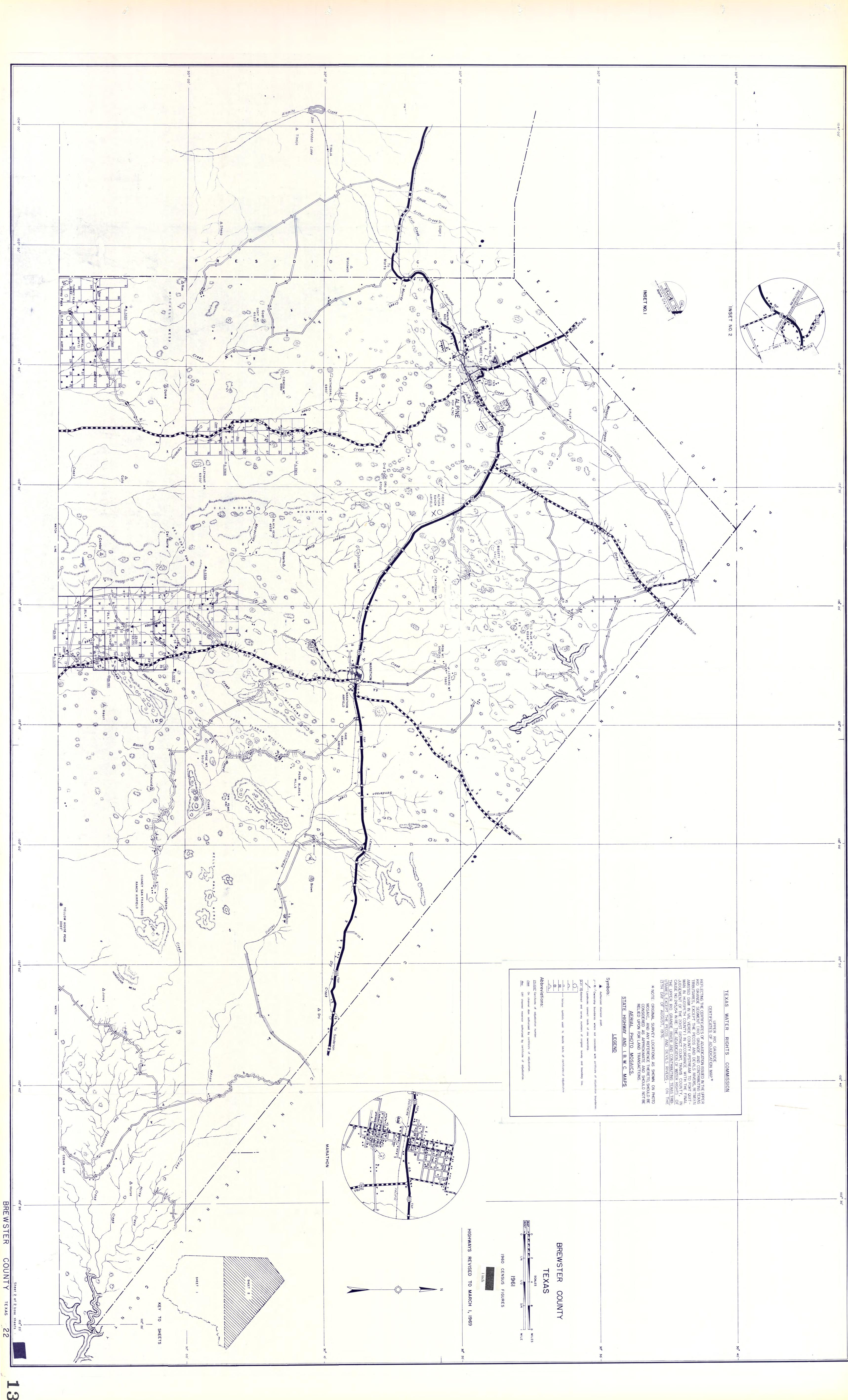
Missing Map Scan Page Epson7105

(The sequence of maps provided is missing this page #)




Missing Map Scan Page Epson7107

(The sequence of maps provided is missing this page #)



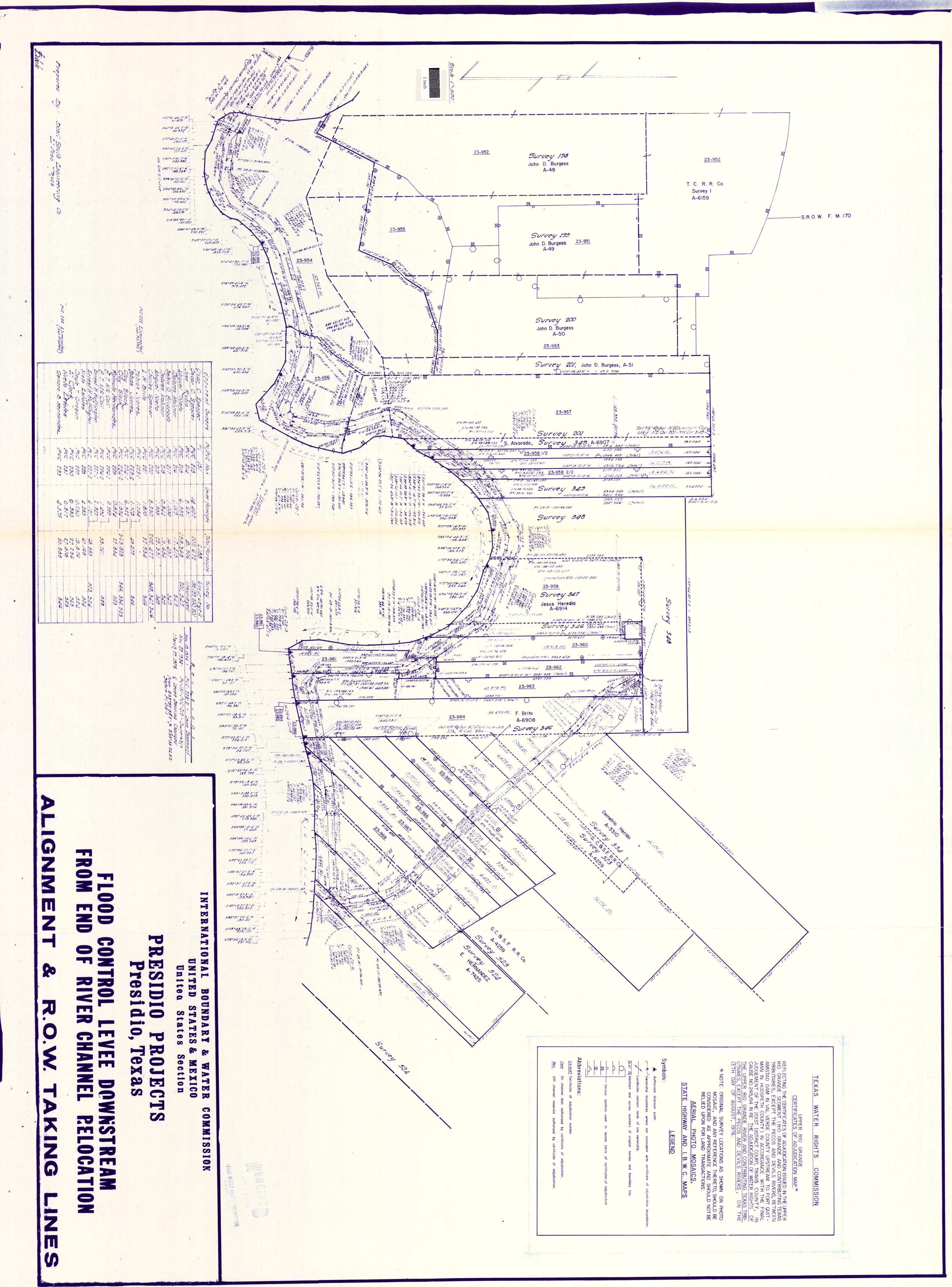


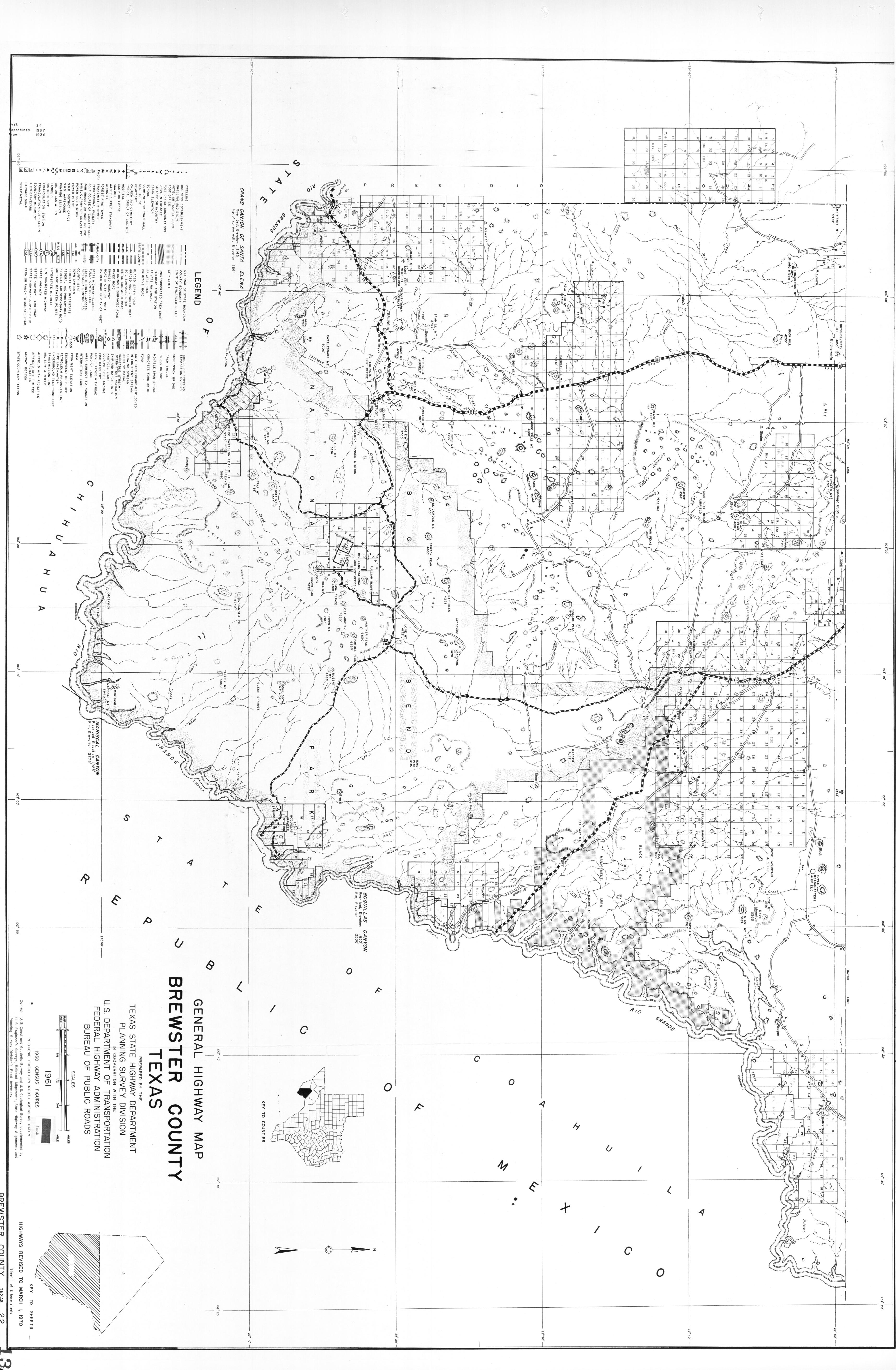
-






-









REFLECTING THE CERTIFICATES OF ADJUDICATION ISSUED IN THE UPPER RIO GRANDE SEGMENT (RIO GRANDE AND CONTRIBUTING TEXAS TRIBUTARIES, EXCEPT THE PECOS AND DEVILS RIVERS, BETWEEN AMISTAD DAM IN VAL VERDE COUNTY UPSTREAM TO FORT QUIT-MAN IN HUDSPETH COUNTY) IN ACCORDANCE WITH THE FINAL JUDGEMENT OF THE 201ST DISTRICT COURT, TRAVIS COUNTY, IN CAUSE NO. 245,154 IN RE: THE ADJUDICATION OF WATER RIGHTS OF THE UPPER RIO GRANDE RIVER AND CONTRIBUTING TEXAS TRIBUTARIES, EXCEPT THE PECOS AND DEVILS RIVERS, ON THE 13TH DAY OF AUGUST, 1976.

* NOTE: ORIGINAL SURVEY LOCATIONS AS SHOWN ON PHOTO MOSAIC, AND ANY REFERENCE THERETO, SHOULD BE CONSIDERED AS APPROXIMATE AND SHOULD NOT BE RELIED UPON FOR LAND TRANSACTIONS.

AERIAL PHOTO MOSAICS, STATE HIGHWAY AND I. B. W. C. MAPS

LEGEND

Symbols:

Authorized diversion point.

1-12-1 Ownership boundaries where not coincident with certificate of adjudication boundaries.

Landhooks connect lands of one ownership. A-IO 15 Abstract and survey numbers of original survey and boundary line.

__

Various symbols used to denote limits of certificates of adjudication ___

_4 Abbreviations:

23-1047 Certificate of adjudication number.

<u>Dam</u> On channel dam authorized by certificate of adjudication.

Res. Off channel reservoir authorized by certificate of adjudication.